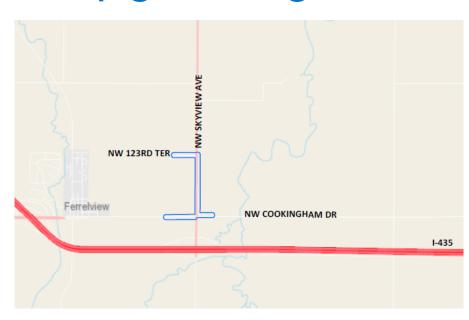


Water Main Replacement

NW 128th Street to NE 46th Street, N Amity Avenue to NE Cookingham Drive

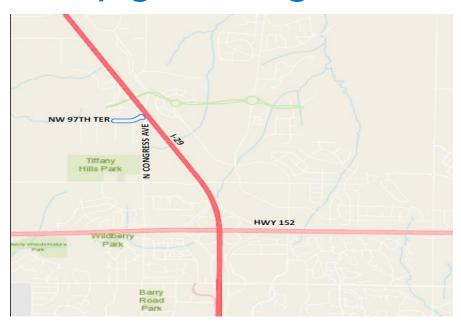




Replacing 19,650 ft of 2-inch, 6-inch, 8-inch, and 12-inch CIP (3.7 miles)

- 1. NW 123rd Terrace between NW Skyview Avenue and dead end near 6133 NW 123rd Terrace.,
- 2. NW Skyview Avenue between NW 123rd Terrace and NW Cookingham Drive.,
- 3. NW Cookingham Drive between NW Skyview Avenue and dead end near 6400NW Cookingham Drive.,
- 4. NW Cookingham Drive between NW Skyview Avenue and dead end near 5805 NW Cookingham Drive.,





Replacing 19,650 ft of 2-inch, 6-inch, 8-inch, and 12-inch CIP (3.7 miles)

- 1. NW 97th Terrace between N Pomona Avenue and N Congress Avenue.,
- 2. N Congress Avenue between NW 97th Terrace and the southeast connection to existing 16-inch DIP main.,

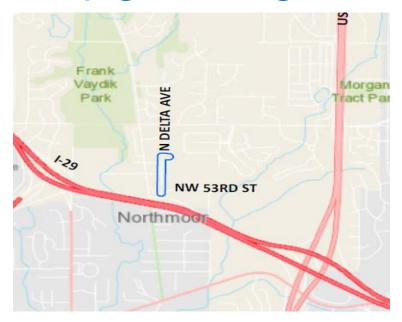




Replacing 19,650 ft of 2-inch, 6-inch, 8-inch, and 12-inch CIP (3.7 miles)

- 1. NW 65th Terrace between N Genessee Street and N Liberty Street.,
- 2. N Genessee Street between NW 64th Terrace and NW 65th Terrace.,
- 3. Branch off of Genessee Street to the dead end near 1589 NW 65th Terrace.,
- 4. Branch off of Genessee Street to the dead end near 6507 NW 65th Terrace.,
- 5. NW 64th Terrace between N Genessee Street and N Holly Street.,
- 6. N Hickory Street between NW 64th Terrace and N Mulberry Drive.,
- 7. N Mulberry Drive between NW 64th Terrace and N Hickory Street





Replacing 19,650 ft of 2-inch, 6-inch, 8-inch, and 12-inch CIP (3.7 miles)

- 1. N Delta Avenue between NW 53rd Street and NW 53rd Terrace.,
- 2. N Delta Avenue between NW 53rd Terrace and north dead end near 5405 N Delta Avenue.,





Replacing 19,650 ft of 2-inch, 6-inch, 8-inch, and 12-inch CIP (3.7 miles)

- N Circle Drive between N Oak Trafficway and N Lindberg Drive.,
- 2. Maple Drive between N Circle Drive and existing 6-inch DIP connection near 613 NE Maple Drive.,





Area 6

1. N Flora Avenue between NE Englewood Road and NE 53rd Street.,

Replacing 19,650 ft of 2-inch, 6-inch, 8-inch, and 12-inch CIP (3.7 miles)



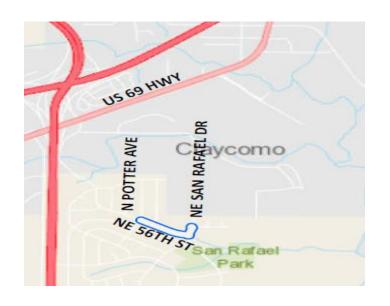


Replacing 19,650 ft of 2-inch, 6-inch, 8-inch, and 12-inch CIP (3.7 miles)

Area 7

1. N Drury Avenue between NE 59th Street and NE 57th Terrace.,





Area 8

- 1. NE 56th Street between N Potter Ave and NE San Rafael Drive.,
- 2. NE San Rafael Drive between the north NE 56th Street intersection and the south NE 56th Street intersection.,

Replacing 19,650 ft of 2-inch, 6-inch, 8-inch, and 12-inch CIP (3.7 miles)



Schedule and Logistics

- Notice to Proceed will be issued May 2023.
- Work to be completed by May 2024.
- 8 separate locations.
- Work will start from North and continue South
- Contractor will provide written notice to impacted customers prior to construction.
- For more information:
 - Postcard with this project
 - www.kcwater.us/projects/current-projects find this project for an information sheet and a link to this recording



Project Team

Daniel Luna KC Water Project Manager

Daniel.luna@kcmo.org

816-513-7221

Gregg Gillaspie KC Water Inspector

gregg.gillaspie@kcmo.org

816-216-9258

Jeremy Gardner Haines & Associates Superintendent

jrmygrdnr@yahoo.com

816-215-2244

Jeff Martin, PE Chief Engineering Officer

Melanie Jollett, PE Water Distribution Division Head

